and the second secon	
77	-

City of Greater Geraldton Municipal Inventory of Heritage Places Place Record

Annea: G	Pla3ce Noumber: o h∪ Category:	41 2
Assessment Date: 7	Last Bevision Date:	2 9 2 0
HCC WA Number:	9A%setID: 1 M	

PLACE DETAILS

	Na s me:	е		е	е		t			ത	m Hø			
	Of ther Names: R					i		аp	eenwi(ht	lΙA	oorh	r d	0	
S	Type of Place:	е	е		t				od m	Но				
	ASddnesss: k R	S	S			i		аp	€ewi(ht	lΙA	oorh	r d	0	
W	Suburt			У	W			a a	а	I				

LOCATION

k	Мар	у	W	3	GPSc7a Za	. I	GPS 927	9	D O	2	9
	Reference:	•			Northing:		Easting:00	000			000



Photo Description:

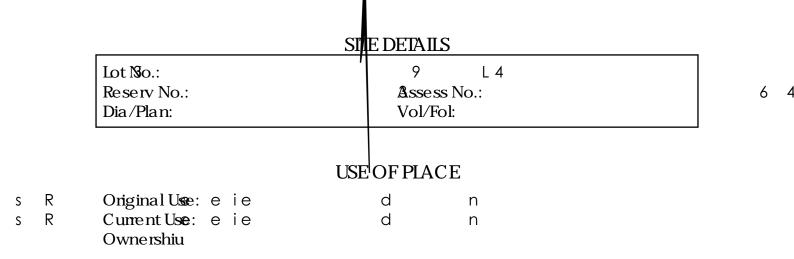
N W

			29	2	0	00	/5 /				
е	е	М	iat		a	dm m	no		n		r
V S	Fe	tew(it	ĕve		h	Ø	f)	Ø	ത	ho

е

)

)



e8e:tG adn 22r 01 1//81


∧keyi	te Seti	ttpt iðrr oo	eibu9tliio.ombd4 n81 1	a Ibono
s e ke	t.FM i	oelm hode y nitpr	p lli oehuht9 ond0 r	n91 n 10
e y	tpwpet te	aydions er e vorl	tooehfe Lom foult tod	h ronr r
; e e e	t ev	iod71mnohoodd d	22mno 1	
e :(e weew	′ yoMrnudin toGai	toalna nrr)


HISTORIC THEMES

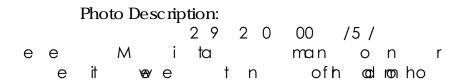
	D	HC WA:	е	eie e ttp:00 ot mhyii ot rko:dmnln m o)
	3 s	S	i	05 pc0yiòin1araddomonn/n r	
S	S		ye e	tt 2 a 0 6 Ir I r	
		AHC:	.iš.ė́r	tsy teenfahlttadhn oon vrrlinn	
	D38	V	ee i	iy ppi5tpolloch rron of	
	ଛ		k.i	t G a 5 n l r o	

STATEMENT OF SIG NIFICANCE

e i eh stood ind-ført i dilea h st oi trl da for r n f e es es ore or ehiiohaketewcennwa wf Lom ss i i tiwtea Mitaeyi ψ ho eiw stiitetFevhsdelneo ie ikeperearetheuddht o h mn 1 † n f s i Get.te bela sepovotenta eaidh pielp toh a h S nl eet е itessa yats athon eli set rlt nohdeh narf Ιαυ nfod km∪ it i r е or lltmn.thpfat ææ eiynoud a ntodr i e k þ n npoogrman o ŧ W hυ ti ee a.1Gh fυ ron е i r 0







eðie:tG adn 22r011//81 e

а




Photo Description:

- 292000/5/ ee Mita manonr
- eit weet n of hod non ho